HURRICANE DORIAN

September 1, 2019 – 5AM



Fri 2AM 90mph Cat 1 There is an increasing risk of heavy rain, Atlanta • strong winds and dangerous storm surge along the NC coast later this week. Thu 2AM 100mph Cat 2 Please continue to monitor the progress of Dorian and consider personal preparations that may be needed. Wed 2AM 115mph Cat 3 Tue 2AM 140mph Cat 4 Mon 2AM 145mph Cat 4 Sun 5AM 150mph Cat 4 Hurricane Dorian [5AM SUN] Location: Approx. 255 miles E of West Palm Beach, FL Max Sustained Winds: 150 MPH Movement: W at 8 MPH CUBA Min Central Pressure: 27.58" (934 mb)

New Your

The NHC Track Forecast Cone is NOT an Impact Cone. Impacts will be felt far from the center of the storm.

TROPICAL-STORM-FORCE WIND SPEED PROBABILITIES September 1, 2019 – 5AM

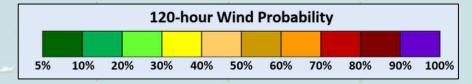
Washington D.O

Atlant

The potential for tropical storm force winds is increasing across eastern NC, especially coastal areas.

Read

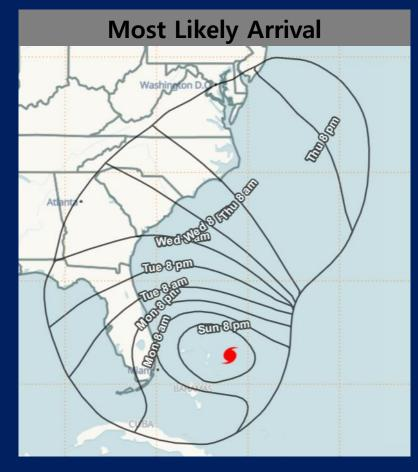
The most likely arrival of tropical storm force winds is late Wednesday into Thursday.



ARRIVAL OF TSF WINDS September 1, 2019 – 5AM



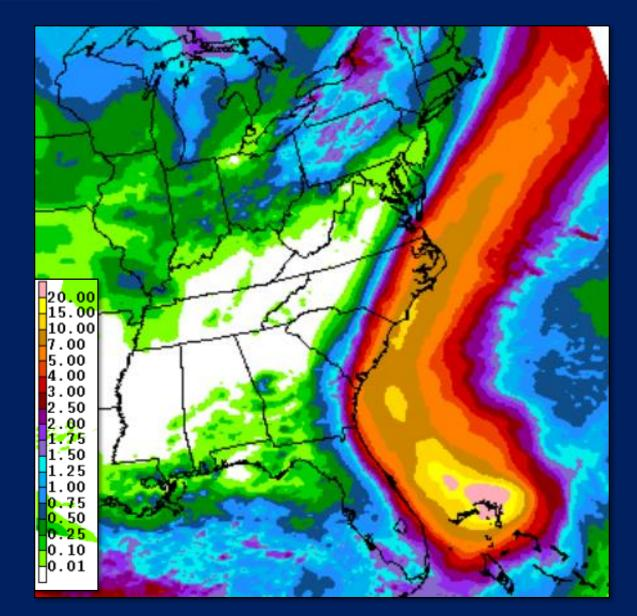




The earliest reasonable time of arrival of tropical storm force winds is early Wednesday morning. The most likely time of arrival of tropical storm force winds is Wednesday night into Thursday morning.

7-DAY RAINFALL FORECAST 8AM Sunday, September 1 – 8AM Sunday, September 8





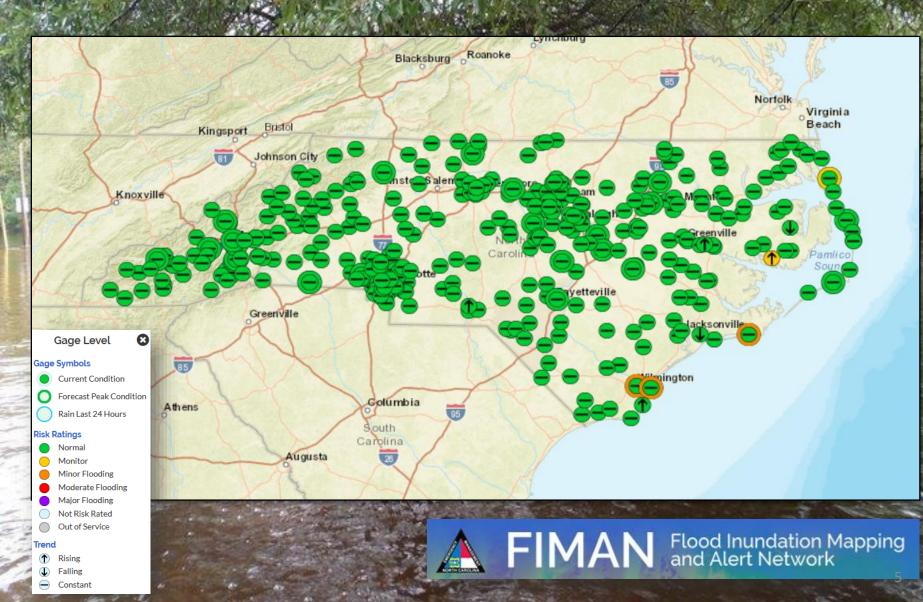
Forecasts indicate the potential for heavy rain across eastern NC.

Exact amounts will be highly dependent on the track and speed of Hurricane Dorian.

Timing for potential heavy rain is currently Thursday into Friday.

RIVER FLOOD OUTLOOK September 1, 2019 – 6:30AM





TROPICAL OUTLOOK

September 1, 2019



