TIMELINE & KEY TAKEAWAYS September 2, 2019 – 5PM



	TUE	WED	THU	FRI	SAT
the contract of the contract o	Isolated to widely scattered showers and thunderstorms possible for portions of eastern NC. Rainfall amounts <1" are anticipated.	Light rain may begin with the outer bands as Dorian approaches the NC Coast. Tropical Storm Force winds are most likely to arrive late Wednesday night.	The greatest impacts fro expected Thursday into F are expected Thursday th threatening inundation side, along the coast, a center of Dorian is expect by early Frida	riday. The heaviest rains nrough early Friday. Life- will be possible sound nd adjacent rivers. The red to be NE of the coast	Conditions continue to improve with mostly sunny skies. Heavy surf is possible.

Hurricane Dorian

1) The greatest impacts are expected late Wednesday night into Friday for Coastal NC

2) Significant impacts are becoming more likely across portions of eastern North Carolina:

- Life-threatening storm surge is possible late Wednesday night Friday
- Heavy rainfall amounts of 5-10", with locally higher amounts up to 15"
- Tropical Storm Force winds likely across Coastal NC

3) Lesser impacts are expected further inland



Atlanta •

Readyle Readyle Morth Carolina

Fri, Sep6 2PM 90mph

Thu Sep5 2PM 110mph

Wed Sep4 2PM 120mph

Tue Sep3 2PM 125mph

BAHAMAS

- Mon Sep2 5PM 145mph

Significant impacts from life-threatening storm surge, heavy rain, and strong winds are becoming more likely across eastern NC late Wednesday night - Friday.

Please continue to monitor the progress of Dorian and consider personal preparations that may be needed.

Hurricane Dorian [5PM MON]

Location: Approx. 105 miles E of West Palm Beach, FL Max Sustained Winds: 145 MPH Movement: Stationary Min Central Pressure: 27.76" (940 mb)

The NHC Track Forecast Cone is NOT an Impact Cone. Impacts will be felt far from the center of the storm.

TROPICAL-STORM-FORCE WIND SPEED PROBABILITIES September 2, 2019 – 5PM

Washington P

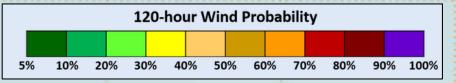
CUBA

Atlan



The potential for tropical storm force winds is increasing across eastern NC, especially coastal areas.

The most likely arrival of tropical storm force winds is late Wednesday night and through the day Thursday.



HURRICANE-FORCE WIND SPEED PROBABILITIES September 2, 2019 – 5PM

BAHAMAS

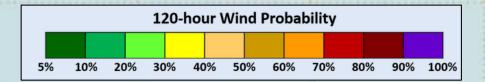
CUBA

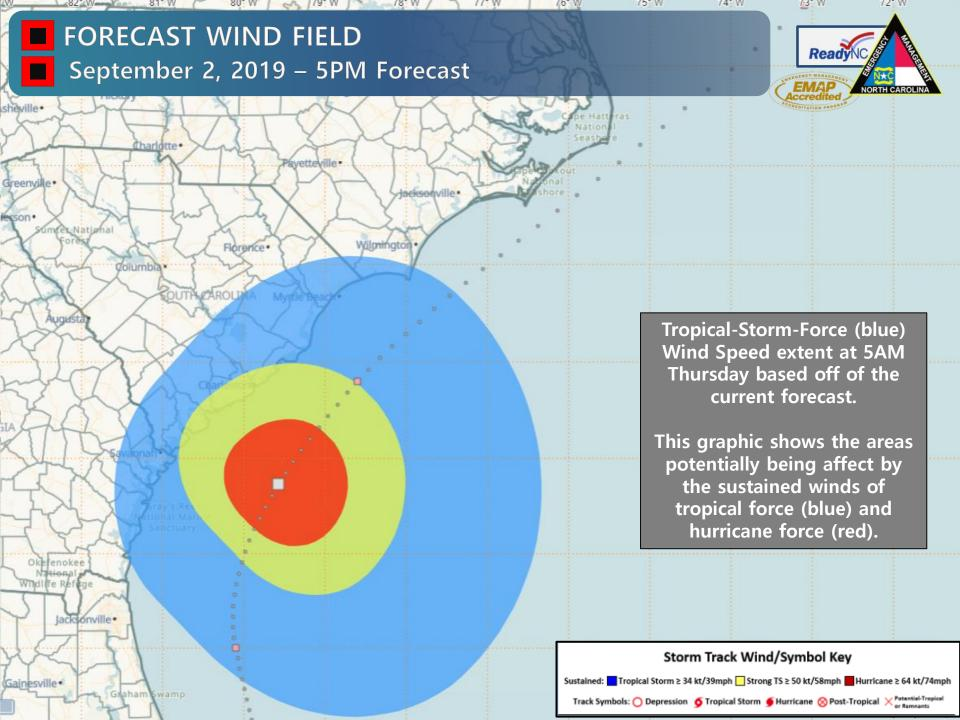
Washineto

Atlanta •



The potential for Hurricane Force winds is slightly increasing for areas along the immediate coast. The placement and potential for hurricane force winds is highly dependent on the track of Dorian.





FORECAST WIND FIELD September 2, 2019 – 5PM Forecast

lorenc

ayetteville.

ille•

nville.

ex National

August

Okerenokee National Indilfe Refere

esville •

lacksonville.

n•

tharlotte •

columbia.

Savaona

Graham Gwamp

Bray's Reef tional Marine 10

75° W

74° W



Tropical-Storm-Force (blue) Wind Speed extent at 2PM Thursday based off of the current forecast.

This graphic shows the areas potentially being affect by the sustained winds of tropical force (blue) and hurricane force (red).

Storm Track Wind/Symbol Key

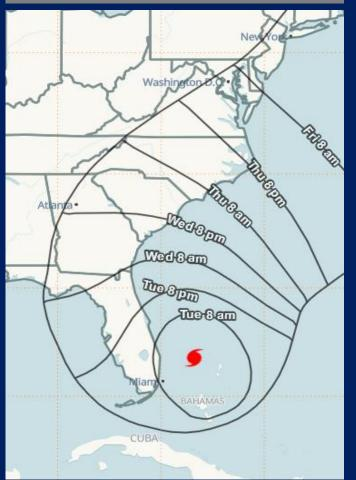
Sustained: Tropical Storm ≥ 34 kt/39mph 🗌 Strong TS ≥ 50 kt/58mph 📕 Hurricane ≥ 64 kt/74mph

ARRIVAL OF TSF WINDS

September 2, 2019 – 5PM



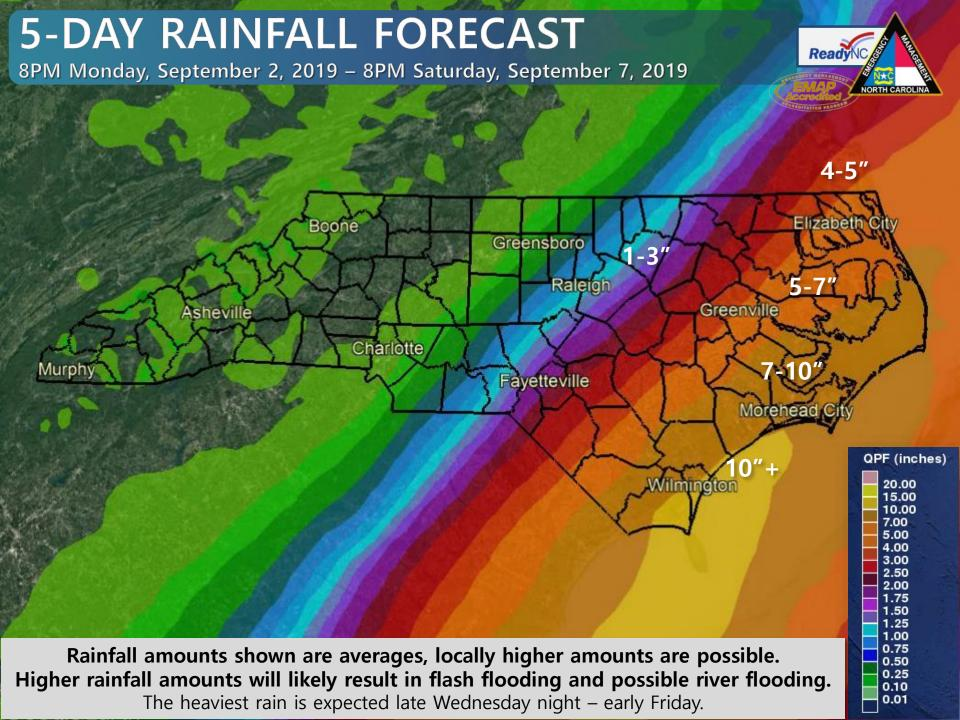
Most Likely Arrival



Earliest Reasonable Arrival



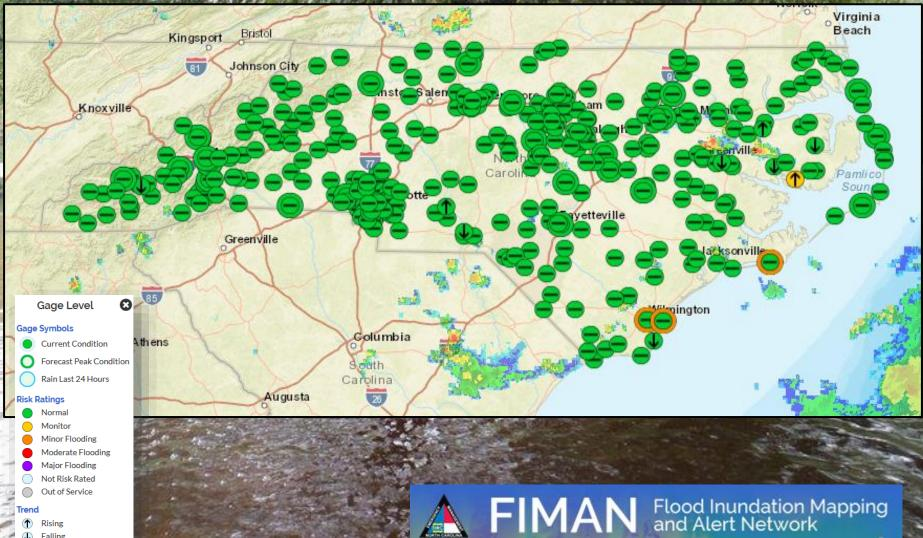
The most likely arrival time of tropical storm force winds is late Wednesday night and through the day Thursday. However, tropical storm force winds could begin as early as midday Wednesday across SE NC.



RIVER FLOOD OUTLOOK September 2, 2019 – 6:00PM



A. 4. 1



Frend

 $\mathbf{\hat{T}}$ Rising Falling J.

Constant



[HAZARD	DETAILS	IMPACTS	TIMING
	Storm Surge	Too early for specific details	Life-threatening storm surge inundation will be possible along the coast, sounds, and adjacent rivers.	Late Wed - Friday
	Inland Flooding	5-10" near the coast (isolated 15") 2-6" east of I-95 <3" across central NC	Rainfall may cause life-threatening flash flooding. Greatest threat east of I-95.	Wed Night – Friday
	Damaging Winds Tropical Storm Force winds possible; lower chance of Hurricane Force winds - highe potential near the coast		Downed trees, widespread power outages, structure damage. Tropical Storm Force winds will most likely begin Wed evening into Thu morning.	TS Force Winds: Late Wed Night – Friday
A CONTRACTOR OF	Tornadoes	Tornado threat will be closely tied to	Wed Night – Thu Night	
	Marine & Coastal	Rip currents, dangerous surf, and be	Monday – Friday	

Threat Levels:	None	Low	Moderate	High	Extreme
Threat Levels.	Hone	Lon	moderate		Extience