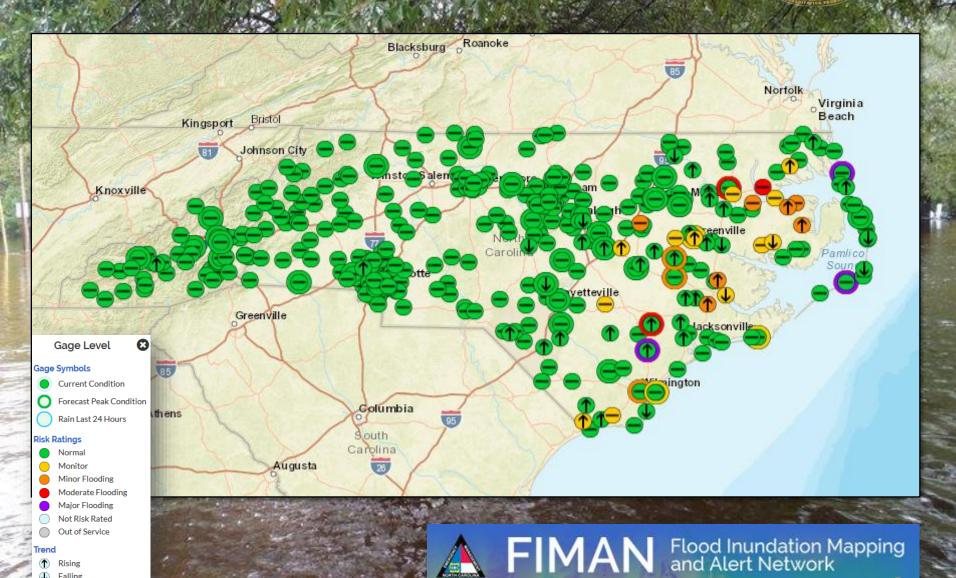


RIVER FLOOD OUTLOOK

September 6, 2019 – 8AM

Rising Falling Constant



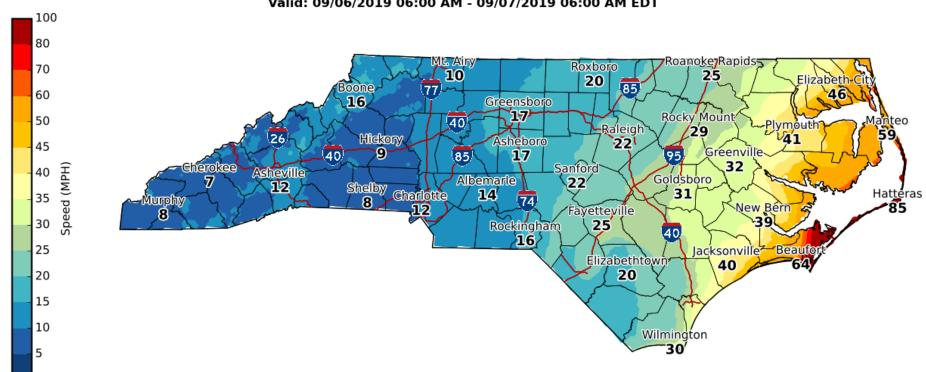


MAX SUSTAINED WINDS FRIDAY

September 6, 2019 – 6AM









National Weather Service North Carolina NWS Offices 09/06/2019 06:11 AM EDT Follow Us:

Sustained tropical storm force winds will continue across northeastern NC with hurricane force winds possible along the immediate coast through early afternoon.

MAX WIND GUSTS FRIDAY

National Weather Service

North Carolina NWS Offices

09/06/2019 06:10 AM EDT

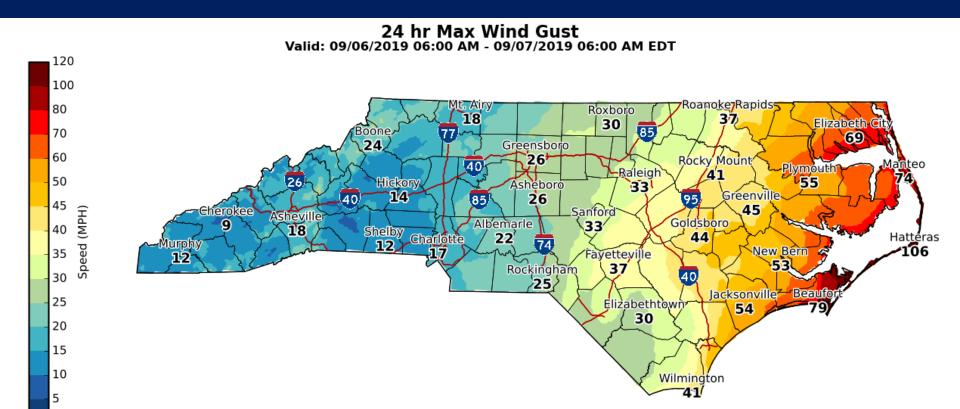
September 6, 2019 – 6AM

0



Follow Us:

weather.gov/rah/nc



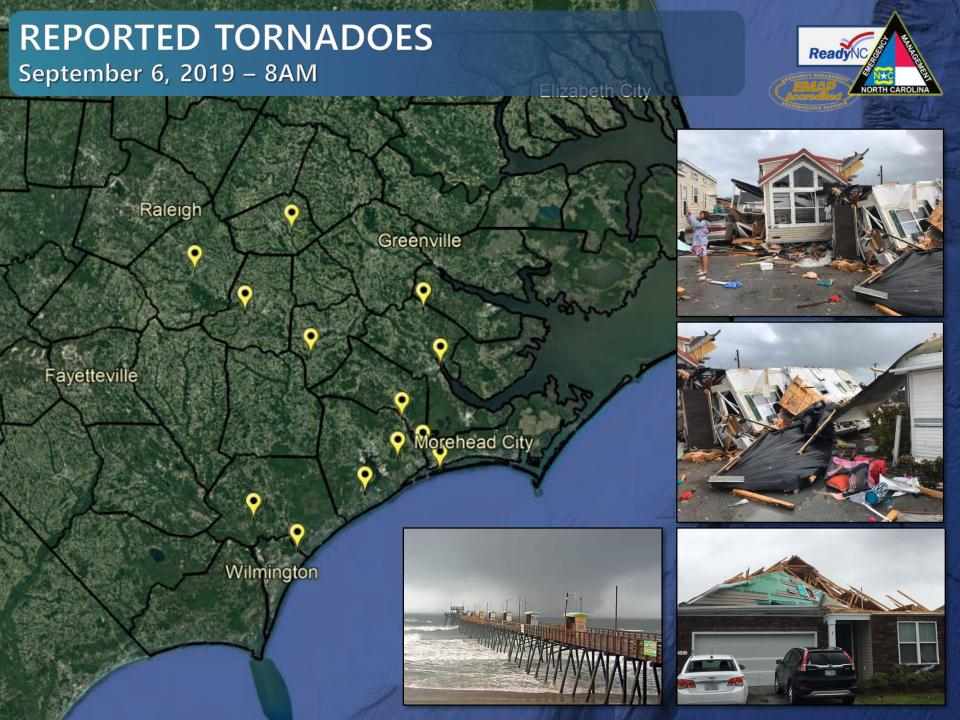
Sustained tropical storm force winds will continue across northeastern NC with hurricane force winds possible along the immediate coast through early afternoon.

PRELIMINARY WIND REPORTS



	Location	Wind Reports
	Cedar Island (Carteret)	96 MPH
	Fort Macon (Carteret)	89 MPH
	Bald Head Island (Brunswick)	89 MPH
	Cape Lookout (Carteret)	82 MPH
	Cherry Point (Craven)	70 MPH
	Wrightsville Beach	67 MPH
	Frisco (Dare)	69 MPH
	Sunset Beach	65 MPH
	Buxton (Dare)	62 MPH
	Jacksonville (Onslow)	62 MPH

These are initial reports (valid 7AM) and subject to update.



DORIAN FLOODING SAFETY



FLASH FLOOD SAFETY TIPS

- Move to higher ground when
 - A Flash Flood Warning is issued
 - Any possibility of a flash flood exists
 - Do not wait for instructions!
- Do not walk through moving water
- Do not drive into flooded areas
- Do not ignore traffic barricades that close off flooded roadways
- Do not camp or park along streams, rivers, or creeks

of flowing water can carry away most vehicles

of fast-moving water can knock over an adult